



Access for Lea Valley homes and jobs

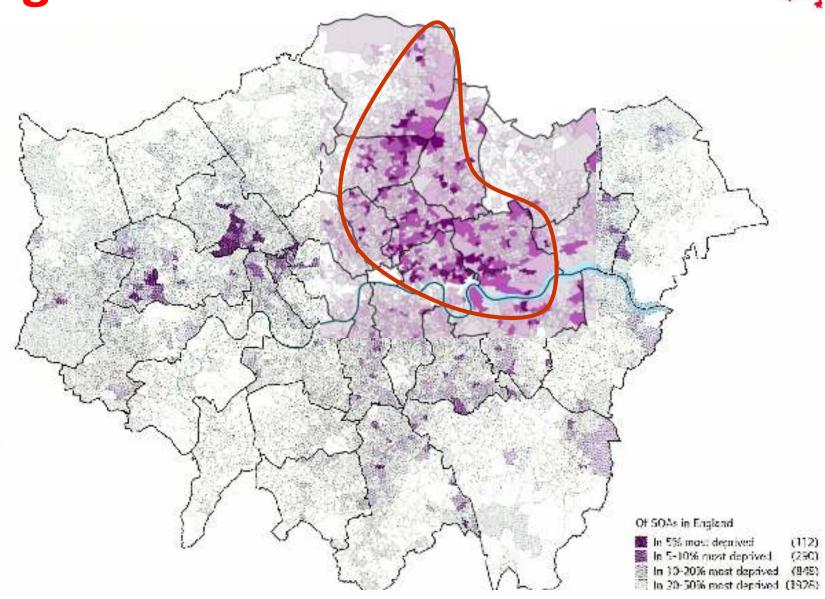
Jonathan Roberts, JRC Transport adviser





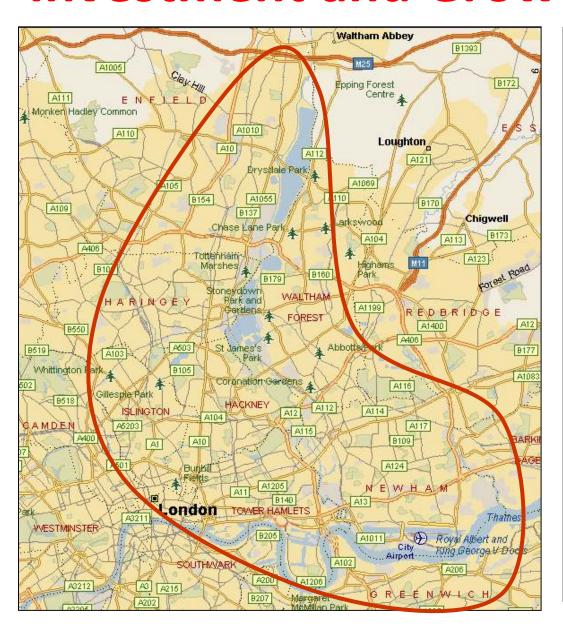
Regeneration needed





Investment and Growth





UPPER LEA VALLEY

London Stansted Cambridge Peterborough growth corridor

London Anglia economic area

Enfield Regeneration

Meridian Water

Tottenham Hale, Blackhorse Lane

Lee Valley Regional Park

Hackney & Waltham Forest MAAs, other strategies

LOWER LEA VALLEY

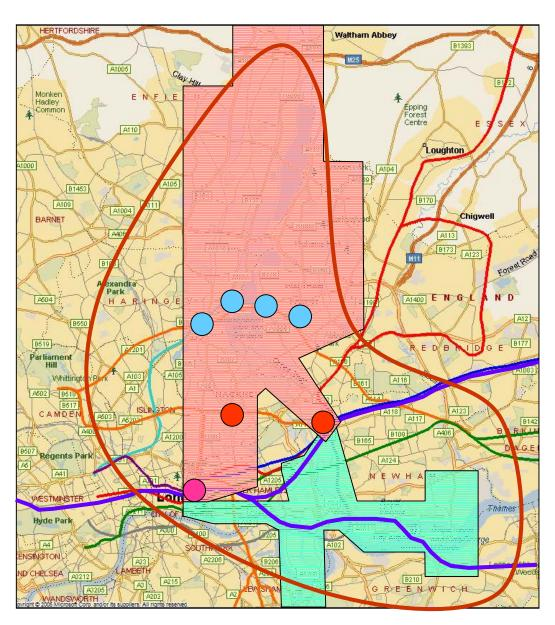
Opportunity area, Stratford City

Olympic Games 2012

Olympics Legacy, MAAs

Rail for Access





KEY ROUTES

North and West of Stratford

West Anglia Routes

Victoria Line

London Overground

South and East of Stratford

Docklands Light Railway

Central, District, Jubilee Lines

Crossrail 1 (from 2019)

WEST ANGLIA INTERCHANGES

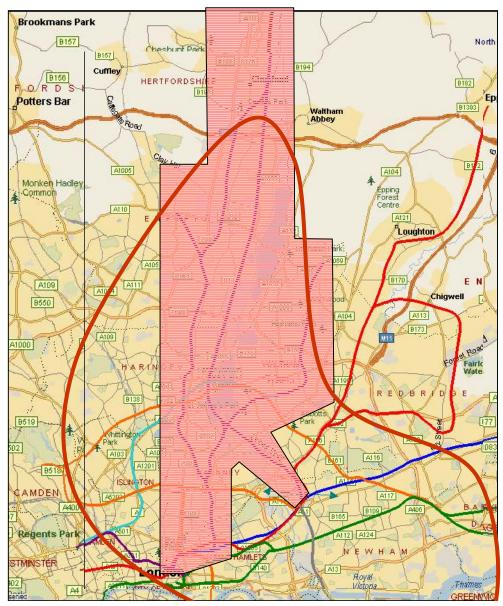
Stratford, Liverpool Street

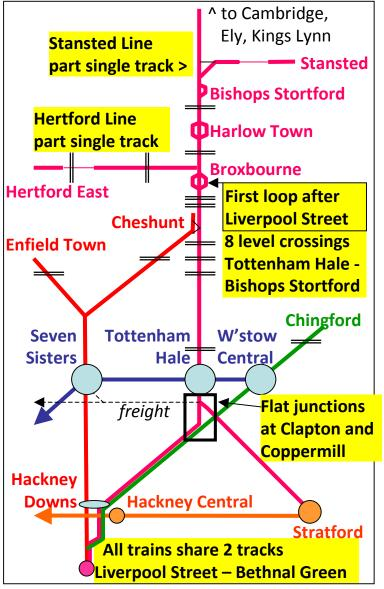
Seven Sisters, Tottenham Hale, Walthamstow Central

Hackney Downs/Central

Upgrade required







Mind the Gaps



London Rail values – What we'd like on West Anglia

Travel in comfort

Reliable, trusted service

Easy to use, frequent, turn up and go

Marketed on tube map

Lifestyle transport supplier

Train frequency Stratford LV, and local stations to Enfield Lock

trains per hour each way	MF peak	offpk	Sat	Sun
Stratford Lea Valley	2	2	2	1
Tottenham Hale	dep	ends	on s	tops
Northumberland Pk	2	1	1	0
Angel Road	2/1	0	0	0
Ponders End	2	2	2	1
Brimsdown	5/2	2	2	1
Enfield Lock	5/2	3	3	1

Lea Valley Line – an undervalued railway?

Station usage surveys Autumn 2011
West Anglia Routes Group/LB Enfield

Provisional results for all stations
Stratford-Tottenham Hale-Enfield Lock

Annual total entry/exit passengers: **12.6m** passengers (**11.1m** excl. Stratford)

Office of Rail Regulation passenger volume 2009/10 (ticket sales, Travelcard/ Oyster use): **5.2m** excluding Stratford

Difference with WARG/LBE: 110%.

Projects supporting Growth



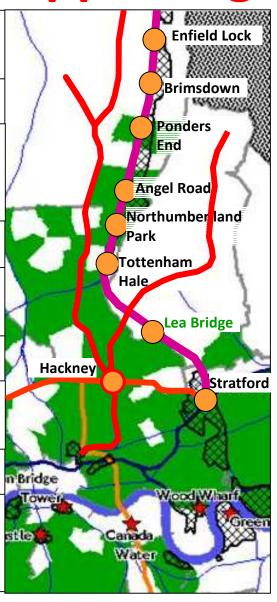
Upper Lea Valley opportunity area

Lea Valley – Stratford local service

Lea Bridge reopened station

Hackney Interchange

Stratford City development and Lower Lea Valley



Extra rail travel:

Transport for London sees 30-40% increase in AM peak period rail demand on West Anglia between 2007 and 2031

Planning for expansion



Two main constraints

(1) Terminal capacity

Current two-track railway full into **Liverpool Street** – 22 trains per hour in peaks

No more room into Liverpool Street until after Crossrail (2019 >)

Alternative destination is **Stratford**, can handle up to 6 trains per hour after Olympics investment

(2) Lea Valley main line

This can't offer good local service without more infrastructure - Stansted Express requires clear track to Broxbourne (first loop)

Planning for expansion



Example of timetable conflict on Lea Valley main line: inners vs outers

Options requiring 6	extra tra	cŀ	c in Pon	de	ers End-l	Enfield Lock	area
Northbound	HFE		SFE		SFP	STX	САМВ
			OR		Peak	Peak	
Tottenham Hale	xx:28		xx:31		xx:31	xx:37	xx.40
	l				I	I	
Northumberland Park	I		xx:33		xx:33	I	
	l				I	1	
Angel Road	I		xx:35		xx:35	I	i
	I						<u> </u>
Ponders End	xx:321/2		xx:381⁄4		xx:38½	xx:41	
	l				extra	I	
Brimsdown	xx:341/2		xx:40%		track	I	
	l				to allow	<u> </u>	İ
Enfield Lock	xx:37	•	xx:43		local	xx:43	
	l				service	I	Ţ
Waltham Cross	xx:39					I	V
Cheshunt	xx:421/2					xx:46	
Broxbourne	xx:461/2					xx:501/2	

Planning for expansion



Route Utilisation Strategy:

Full 4-tracking Coppermill to Broxbourne not afforded: £800m+

Proposal is to create first Phase: adaptable and expandable over time

3rd track: segregated local trains Stratford – Tottenham – Brimsdown

Segregation from Lea Bridge allows extra local station at Picketts Lock

Option C2a, £25-35m capital

- segregated Brimsdown only
- benefit : cost ratio 11.2 : 1 13.7 : 1
- high value for money but ...
- <u>not</u> all stations 4 tph at all times
- train intervals <u>not</u> regular 15 minute
- skip-stop service can't always travel from one station to next
- <u>not</u> proven operationally robust

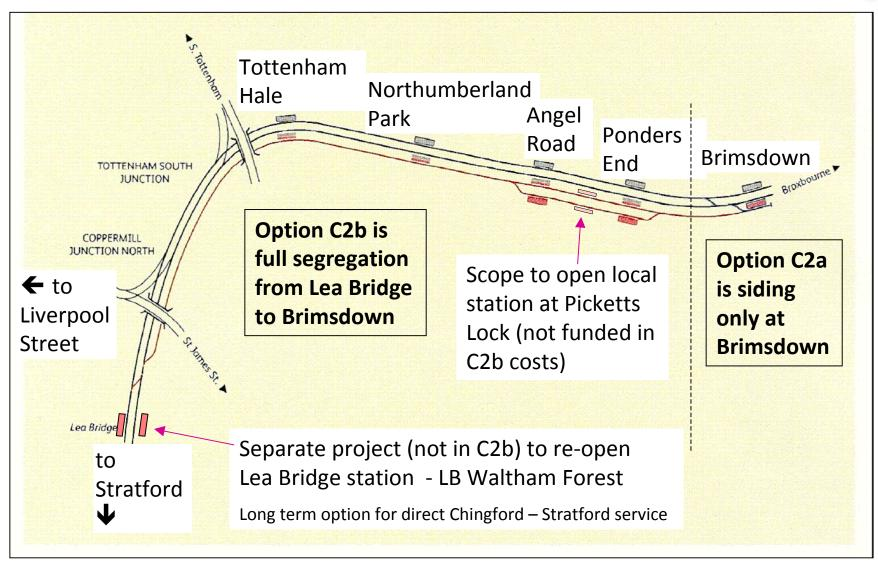
Option C2b, £232-247m capital

- full segregation from Lea Bridge
- benefit : cost ratio 2.7 : 1 2.9 : 1
- high value for money
- 4½ mile 3rd track, with 2½ mile loop
- capable of regular trains every 15 min
- service calling all stops

Larger schemes were also modelled

Lee Valley rail options





Next steps



Tasks:

- Need and gap
- Business case
- **Options**
- Initial Industry Plan

Status:

- √ identified
- ✓ Network Rail level 2
- √ identified in RUS
- ✓ included in Network Rail plan

- Initial ORR review
- Validation of options
- Full ORR review
- Go ahead

under way

under way as urgent priority

HLOS2 (Govt. position) due 2 July 2012 + funding

Summer 2012 - Autumn 2013

Autumn 2013

Construction and open 2014-15 if C2a, ?different if C2b

Other projects under way



Post-riots recovery investment

Lea Bridge Station (LB Waltham Forest)

Westfield section 106 funds now ca. £5m

To be committed by end 2012

Hackney Interchange (LB Hackney)

Simple connector Central < > Downs ca. £4m

Projects supporting Growth **ENFIELD**



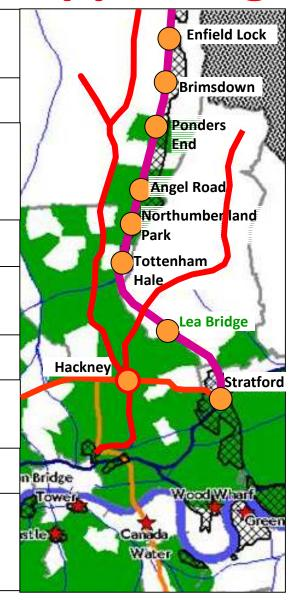
Upper Lea Valley opportunity area

Lea Valley – Stratford local service

Lea Bridge reopened station

Hackney Interchange

Stratford City development and Lower Lea Valley



JRC

Jonathan Roberts jr@jrc.org.uk 07545 641204